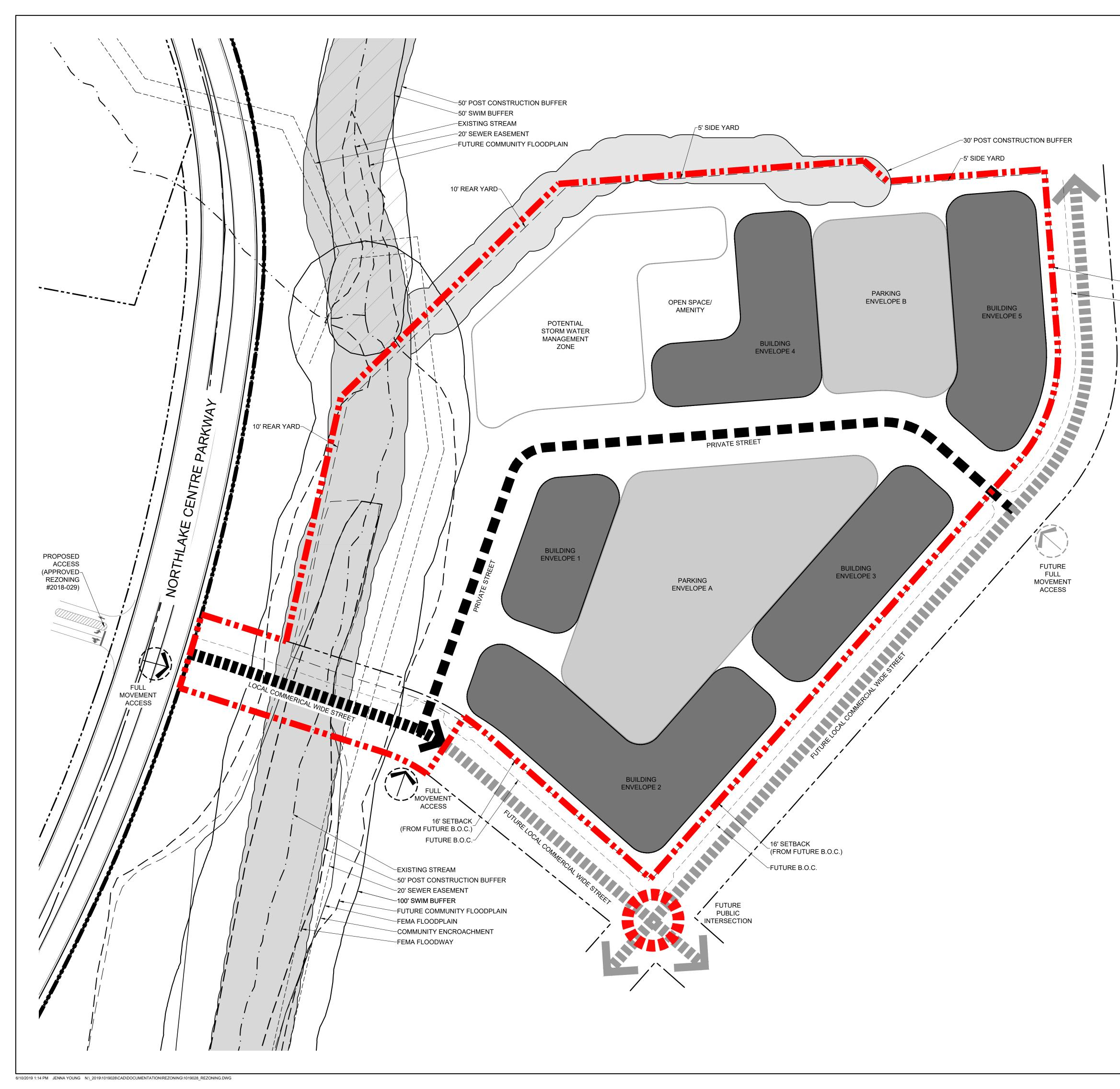


TECHNICAL DATA SHEET

RZ-1

ORIGINAL SHEET SIZE: 24" X 36"



SITE LEGEND

PROPOSED PROPERTY LINE/ ZONING BOUNDARY PROPOSED PUBLIC ROAD FUTURE PUBLIC ROAD PROPOSED PRIVATE ROAD PROPOSED SETBACK **PROPOSED FUTURE R/W** FUTURE PUBLIC INTERSECTION \bigcirc FULL ACCESS MOVEMENT \bigcirc FUTURE ALL ACCESS MOVEMENT

16' SETBACK (FROM FUTURE B.O.C.) -FUTURE B.O.C.

NOT FOR CONSTRUCTION

KEY MA

LandDesign.

223 NORTH GRAHAM STREET CHARLOTTE, NC 28202 704.333.0325 WWW.LANDDESIGN.COM

NORTHLAKE **MULTI-FAMILY**

DAVIS DEVELOPMENT

CHARLOTTE, NC

REZONING #2019-061 h

LANDDESIGN PROJ.# 1019028

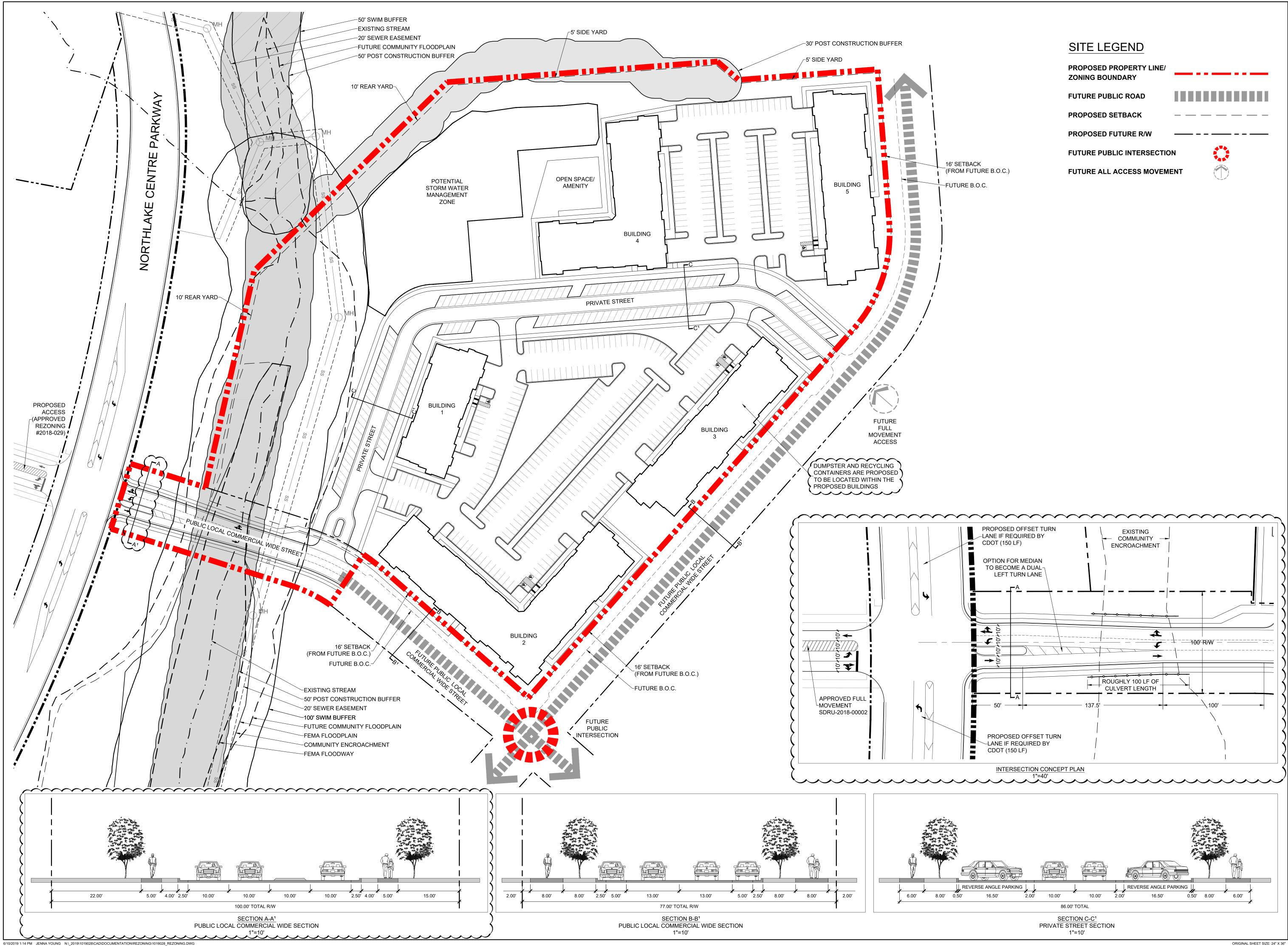
F	REVISION	I / ISSUA	NCE
NO.	DESCRIPTION		DATE
1	INITIAL REZONING SUBMITTAL		04.05.19
2	PER CITY C	COMMENTS	06.10.19
	SIGNED BY:		
	AWN BY: ECKED BY:	LD LD	
SCALE		NC	DRTH
	T: N/A RZ: 1"=60'		D
0	30'	60'	120'

TECHNICAL DATA SHEET

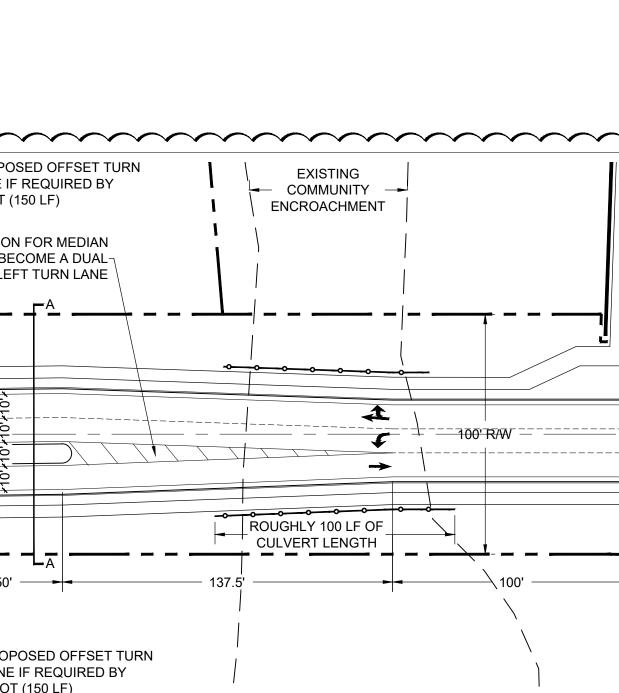
SHEET TITLE

ORIGINAL SHEET SIZE: 24" X 36"





		LandDesign. 223 NORTH GRAHAM STREET CHARLOTTE, NC 28202
	SITE LEGEND	704.333.0325 WWW.LANDDESIGN.COM
	PROPOSED PROPERTY LINE/	
	FUTURE PUBLIC ROAD	
	PROPOSED SETBACK	
	PROPOSED FUTURE R/W	
	FUTURE PUBLIC INTERSECTION	
.C.)	FUTURE ALL ACCESS MOVEMENT	
		KEY MAP



NOT FOR


CONSTRUCTION

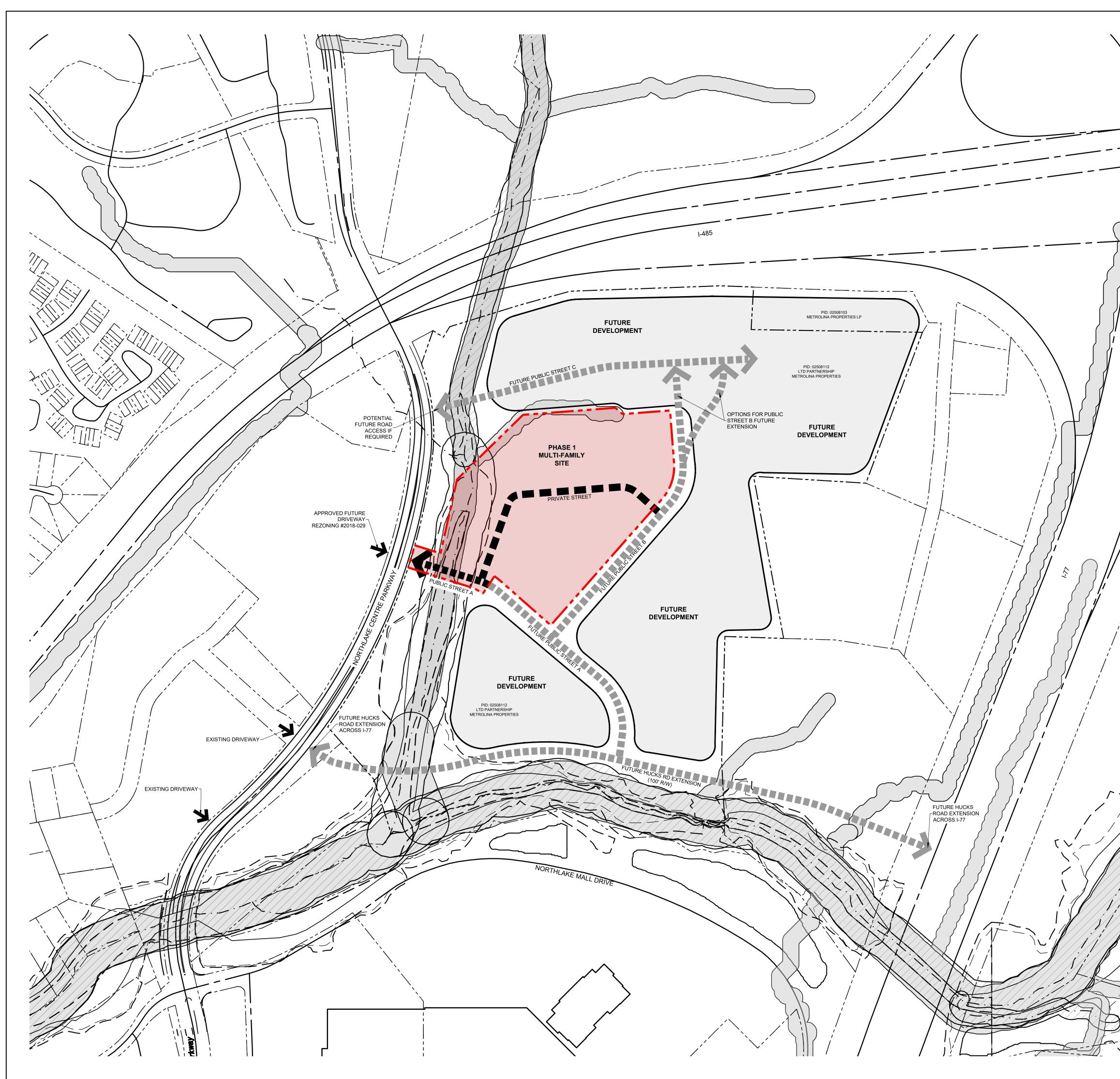
NORTHLAKE **MULTI-FAMILY**

DAVIS DEVELOPMENT

CHARLOTTE, NC

REZONING #2019-061 Lunn





6/10/2019 1:14 PM JENNA YOUNG N:_2019\1019028\CAD\DOCUMENTATION\REZONING\1019028_REZONING.DWG

SITE LEGEND PROPOSED PROPERTY LINE/ ZONING BOUNDARY PUBLIC STREET FUTURE PUBLIC STREET PRIVATE STREET FUTURE DEVELOPMENT EXISTING DRIVEWAY LOCATION	
	<text><text><text><text><text><text></text></text></text></text></text></text>
	REVISION / ISSUANCE NO. DESCRIPTION DATE 1 INITIAL REZONING 04.05.19 2 PER CITY COMMENTS 06.10.19 2 PER CITY COMMENTS 06.10.19 3 PER CITY COMMENTS 06.10.19 4
ORIGINAL SHE	ROADWAY CONNECTIVITY SHEET NUMBER RZ-4



Site Development Data: --Acreage: ±(14.55)acres

--**Tax Parcel #:** a portion of 025-081-12 --Existing Zoning: BP

--Proposed Zoning: UR-2(CD)

--Existing Uses: Vacant

--Proposed Uses: Residential dwellings units as permitted by right, and under prescribed conditions, together with accessory uses, as allowed in the UR-2 zoning district (all as more specifically described and restricted below in Section 3). --Maximum Number of Residential Dwelling Units: Up to 300 multi-family residential dwelling units as allowed by right and under prescribed conditions in the UR-2 zoning district. --Maximum Building Height: Up to four (4) stories and not to exceed 65 feet. Height to be measured per the Ordinance.

--Parking: As required by the Ordinance.

1. General Provisions:

a. Site Location. These Development Standards, the Technical Data Sheet, Schematic Site Plan and other site plan sheets form this rezoning plan (collectively referred to as the "Rezoning Plan") associated with the Rezoning Petition filed by Davis Development. ("Petitioner") to accommodate the development of a high quality residential community on an approximately (14.55) acre site located at 10046 Northlake Centre Parkway (the "Site").

b. Zoning Districts/Ordinance. Development of the Site will be governed by the Rezoning Plan as well as the applicable provisions of the City of Charlotte Zoning Ordinance (the "Ordinance"). Unless the Rezoning Plan establishes more stringent standards, the regulations established under the Ordinance for the UR-2(CD) zoning classification shall govern all development taking place on the Site, subject to the Optional Provisions provided below.

Graphics and Alterations. The schematic depictions of the uses, parking areas, sidewalks, structures and buildings, building elevations, driveways, streets, building and parking envelopes other development matters and site elements (collectively the "Development/Site Elements") set forth on the Rezoning Plan should be reviewed in conjunction with the provisions of these Development Standards. The layout, locations, sizes and formulations of the Development/Site Elements depicted on the Rezoning Plan are graphic representations of the Development/Site elements proposed. Changes to the Rezoning Plan not anticipated by the Rezoning Plan will be reviewed and approved as allowed by Section 6.207 of the Ordinance.

Since the project has not undergone the design development and construction phases, it is intended that this Rezoning Plan provide for flexibility in allowing some alterations or modifications from the graphic representations of the Development/Site Elements. Therefore, there may be instances where minor modifications will be allowed without requiring the Administrative Amendment Process per Section 6.207 of the Ordinance. These instances would include changes to graphics if they are:

i. minor and don't materially change the overall design intent depicted on the Rezoning Plan.

The Planning Director will determine if such minor modifications are allowed per this amended process, and if it is determined that the alteration does not meet the criteria described above, the Petitioner shall then follow the Administrative Amendment Process per Section 6.207 of the Ordinance; in each instance, however, subject to the Petitioner's appeal rights set forth in the Ordinance.

d. Number of Buildings Principal and Accessory. The total number of principal buildings to be developed on the Site will be limited to seven (7). Accessory buildings and structures located on the Site shall not be considered in any limitation on the number of buildings on the Site. Accessory buildings and structures will be constructed utilizing similar building materials, colors, architectural elements and designs as the principal building(s) located within the same Development Area as the accessory structure/building.

2. Permitted Uses, Development Area Limitations:

a. The principal buildings constructed on the Site may be developed with up to 300 multi-family residential dwellings units as permitted by right, under prescribed conditions above together with accessory uses allowed in the UR-2(CD) zoning district.

3. Access.

a. Access to the Site will be from Northlake Centre Parkway via the extension of a new public street as generally depicted on the Rezoning Plan, subject to adjustments as set forth below.

b. The portion of the new public street to be constructed as part of the development of the Site will have a varied cross-section as generally depicted on the Rezoning Plan. The public street will be constructed as generally indicated on the cross-sections provided on Sheet RZ-3, and will be extend to the Site's internal private street as part of the development of the Site as generally depicted on the Rezoning Plan. A minimum of 100 feet of right-of-way will provided for the new public street starting at its intersection with Northlake. Centre Parkway and extending for approximately 288 feet into the Site as generally depicted on the Rezoning Plan. The Petitioner will construct an offset southbound left turn lane in Northlake Centre Parkway with 150 feet of storage if required

by CDOT.

d. A private street constructed to a public street standards ("Residential Wide") will be constructed on the Site as generally depicted on the Rezoning Plan. This private street will be constructed with reverse angle parking spaces. A public access easement will be provided along this proposed private street. The Petitioner reserves the right to request the elimination of a portion of the sidewalk located on the west side of the private street, during the land development approval process for the Site. The Petitioner may request the elimination of the portion of the sidewalk along the private street where the private street abuts the existing creek and no residential buildings are adjacent to the street.

e. The public streets noted as "Future Public Local Commercial Wide Street" on the Rezoning Plan will be constructed in connection with the applicable future development taking place on the abutting parcel.

f. The alignment of the vehicular circulation and driveways may be modified by the Petitioner to accommodate changes in traffic patterns, parking layouts and any adjustments required for approval by the Charlotte Department of Transportation (CDOT) in accordance with published standards so long as the street network set forth on the Rezoning Plan is not materially altered.

{g. Any required roadway improvement will be approved and constructed prior to the issuance of the issuance of the subject to the petitioner ability to post a bond for any improvements not in place at the time of the issuance of Any required roadway improvement will be approved and constructed prior to the issuance of the certificate of occupancy for the the first certificate of occupancy. The Petitioner will dedicate via fee simple conveyance any additional right-of-way indicated on the Rezoning Plan as right-of-way to be dedicated, the additional right-of-way will be dedicated prior to the issuance of the first certificate of occupancy. The Certification will provide a permanent sidewalk easement for any of the proposed sidewalks located along the public streets located outside of the right-of-way. The permanent sidewalk easement will be located a minimum of two (2) feet behind the sidewalk where feasible.

4. <u>Streetscape, Buffer, Landscaping Open Space and Screening:</u>

a. A sixteen (16) foot setback as measured from the proposed back of curb along in the internal private street will be provided (A 16) foot setback will also be provided where the Site abuts the Future Public Local Commercial Wide Streets indicated on the Rezoning

b. An eight (8) foot planting strip and an eight (8) foot sidewalk will be provided along both sides of the new public street extending from Northlake Centre Parkway to the Site, and along both sides of the internal private street as generally depicted on the Rezoning Plan provided, however, the streetscape may be amended to accommodate on-street parking and the proposed creek crossing. The Petitioner (reserves the right to request the elimination of a portion of the sidewalk located on the west side of the private street, during the land development approval process for the Site. The Petitioner may request the elimination of the portion of the sidewalk along the private street where the private street abuts the existing creek and no residential buildings are adjacent to the street. ______ The Petitioner will provide an improved open space amenity area as generally depicted on the Rezoning Plan. The improved open space area will contain a minimum of 4,000 square feet and will be improved with landscaping, hardscape areas, walkways, seating {areas, and lighting.

d. Meter banks will be screened where visible from public view at grade level.

(e. Dumpster and recycling containers are proposed to be located within the proposed buildings (e.g. trash rooms and garbage chutes). The Petitioner may choose to relocate the required dumpster and recycling containers outside of the buildings in dumpsters or in a trash compactor. The final location of the trash handling containers to be determined during the land development approval process.

5. General Design Guidelines:

a. The building materials used on the principal buildings constructed on Site will be a combination of portions of the following: brick, stone, precast stone, precast concrete, synthetic stone, cementitious fiber board, stucco, EIFS, decorative block and/or wood ("Proffered Exterior Building Materials"). Vinyl or aluminum as a building material may only be used on windows, soffits and on handrails/railings. The proposed building will be designed and constructed so that the each building elevation(s) that abut/face an existing or proposed Public or Private Street have at least 30% masonry (including but not limited to brick, stone, precast brick, precast stone, and/or stucco) exclusive of windows, doors and roofs.

b. The maximum contiguous area without windows or doors on any floor shall not exceed 20 feet in length. Where blank or unarticulated walls 20' or greater cannot be addressed principally with doors or windows, they shall be treated with a combination the following options: (i) a higher level of transparency on the ground floor (exaggerated or larger windows indicative of living areas); and (ii) horizontal and vertical variations in wall planes. If the final architectural design cannot meet the design standards for blank wall articulation, alternative innovative design solutions may be considered for approval by the Planning Director.

c. Buildings over 150 feet in length shall provide facade variations that visually separate the individual units. This can be accomplished through measures such as window arrangement and size variation, Balcony arrangement, unit entrance design, roof variation, material changes, and/or offset wall planes.

d. Residential building entrances shall be at or slightly above grade and shall be highly visible and architecturally treated as prominent pedestrian entrances through a combination of at least five (5) of the following features: (i) decorative pedestrian lighting/sconces; (ii) architectural details carried through to upper stories; (iii) covered porches, canopies, awnings or sunshades; (iv) archways; (v) transom windows; (vi) terraced or raised planters that can be utilized as seat walls; (vii) common outdoor seating enhanced with specialty details, paving, landscaping or water features; (viii) double doors; (ix) stoops or stairs; and/or (x) contrasting pavement from primary sidewalk.

e. To provide a level of comfort and security for residents on the first floor of residential buildings, the first floor shall be visually and physically separated from the sidewalk. Examples include increasing the setback, installing additional landscaping, raising or lowering the first floor or other methods.

f. Where ground floor connection to units is not possible and a shared or common entry is used, transition from the street to the entry itself is provided to create a unique sense of entry for pedestrians. The ground level transitions are thoughtfully designed and incorporated into the overall character of the building and include any / all the following: changes in grade or setback, stairs, low masonry walls, ornamental railing, changes in paving material, additional landscaping or other methods.

g. Buildings are placed to present a front or side façade to all network required streets (public or private). h. Buildings front a minimum of 50% of the total network required street frontage on the site (exclusive of driveways, pedestrian access, points, accessible open space, tree save or natural areas, tree replanting areas and storm water facilities). i. Parking lot areas are not located between any building and any network required public or private street however, parking lot

areas may be located to the side as generally depicted on the Rezoning Plan. Provide usable and accessible open space at a minimum of 1 square foot/100 square feet gross floor area or 1 square feet /200 square feet lot area, whichever is greater, incorporating seating, plantings and/or other amenities. k. Internal sidewalk connections shall be provided between buildings and from buildings to all publicly accessible on-site facilities (parking areas, bicycle facilities, open space, etc.) and abutting or adjacent parks, greenways, bikeways, trails, developments and transit stops. Internal sidewalks shall be hard surfaced and at least 5 feet in width unless connecting to four units or less.

l. Fences or walls used for screening shall be constructed in a durable fashion of brick, stone, other finished masonry materials, wood split-rail, metal or other materials specifically designed as fencing materials. m. Service equipment such as dumpsters, refuse areas, recycling and storage are screened from view from public streets with materials and design to be compatible with principal structures. Such design includes a minimum 20% Preferred Exterior Building

the building and roof design to the maximum extent feasible, using parapet walls or similar architectural treatments. be decorative.

p. Roof line variation every 30 feet is required. This can be accomplished by using vertical offset in height, ridge lines, gables, cornices, dormers, roof top patios, material changes, and/or other architectural features such as trellises, portals or porches. q. For flat roofs, a parapet extends above the roof plane and include an element that provides a visual termination of the façade. The parapet extends far enough above the roof plane that all mechanical equipment is concealed from views extending to the far edge of any

adjacent ROW.

minimum (4:12), excluding buildings with a flat roof and parapet walls. 6. Environmental Features:

Ordinance.

b. The location, size, and type of storm water management system depicted on the Rezoning Plan are subject to review and approval as part of the full development plan submittal and are not implicitly approved with this rezoning petition. Adjustments may be necessary in order to accommodate actual storm water treatment requirements and natural site discharge points.

c. The Site will comply with the Tree Ordinance.

7. Lighting:

a. All new attached and detached lighting shall be fully shielded downwardly directed and full cut off fixture type lighting excluding lower, decorative lighting that may be installed along the driveways, sidewalks, and parking areas.

b. Detached lighting on the Site, except street lights located along public streets, will be limited to 22 feet in height.

8. Amendments to the Rezoning Plan:

a. Future amendments to the Rezoning Plan (which includes these Development Standards) may be applied for by the then Owner or Owners of the applicable development area or portion of the Site affected by such amendment in accordance with the provisions herein and of Chapter 6 of the Ordinance.

9. Binding Effect of the Rezoning Application:

a. If this Rezoning Petition is approved, all conditions applicable to the development of the Site imposed under the Rezoning Plan will, unless amended in the manner provided herein and under the Ordinance, be binding upon and inure to the benefit of the Petitioner and subsequent owners of the Site or Development Areas, as applicable, and their respective heirs, devisees, personal representatives, successors in interest or assigns.

Materials or a Class B buffer not less than 10 feet in depth at all above grade perimeter not paved for access. n. All rooftop mechanical equipment on buildings shall be screened from public view from below by integrating the equipment into

o. Ventilation grates or emergency exit doors located at the first floor level in the building facade oriented to any public street must

r. For pitched roofs (not including details that may include crickets, towers or other elements that slope back to the primary roof) the

a. The Site shall comply with the Charlotte City Council approved and adopted comply with the Post Construction Stormwater

