

±0.86 ACRES TAX PARCELS: 17518221, 17518222, 17518223, AND 17518224 EXISTING USES: SINGLE FAMILY DETACHED DESIGN PROPOSED USES: UP TO 16 RESIDENTIAL-ONLY SINGLE FAMILY ATTACHED (TOWNHOME) UNITS

> LANDSCAPE ARCHITECTURE CIVIL ENGINEERING


TRANSPORTATION PLANNING

www.drgrp.com

**RESOURCE** 

GROUP

2459 Wilkinson Blvd, Ste 200 Charlotte, NC 28208



REZONING PETITION FOR PUBLIC HEARING

2018-024

REZONING DOCUMENT

SCHEMATIC SITE PLAN

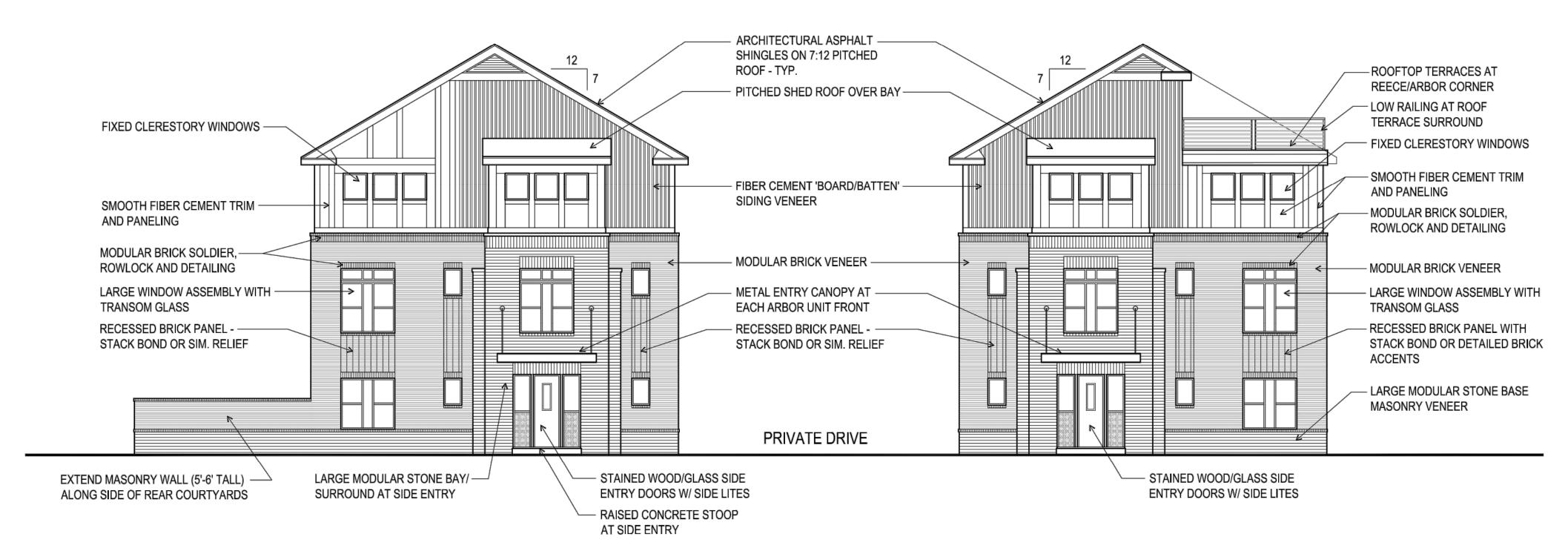
090-026 PROJECT #: DRAWN BY: CHECKED BY:

FEBRUARY 13, 2018

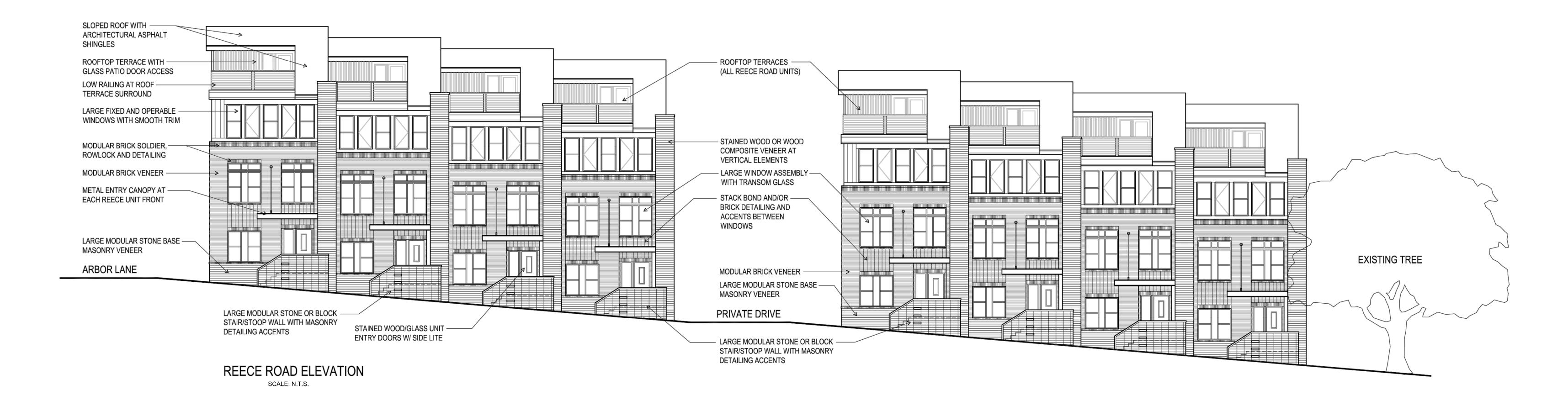
REVISIONS:

1. 04/16/18 - PER SITE UPDATES 2. 05/14/18 - PER SITE UPDATES /3.07/23/18 - PER SITE UPDATES

RZ1.0



## ARBOR LANE ELEVATION SCALE: N.T.S.



## THE DRAKEFORD CO.

1914 BRUNSWICK AVE.
SUITE 1A
CHARLOTTE, NORTH CAROLINA

## REECE ROAD SITE

CHARLOTTE, NORTH CAROLINA





RENDERING PROVIDED IS TO REFLECT THE ARCHITECTURAL STYLE AND QUALITY OF THE TOWNHOMES THAT MAY BE CONSTRUCTED ON THE SITE. THE ACTUAL TOWNHOMES CONSTRUCTED ON THE SITE MAY VARY FROM THIS ILLUSTRATION AS LONG AS THE GENERAL ARCHITECTURAL CONCEPTS AND INTENT ILLUSTRATED IS MAINTAINED.

THE DRAKEFORD CO.

1914 BRUNSWICK AVE. SUITE 1A CHARLOTTE, NORTH CAROLINA

## REECE ROAD SITE

CHARLOTTE, NORTH CAROLINA

