



**REQUEST** Current Zoning: I-2 (general industrial)

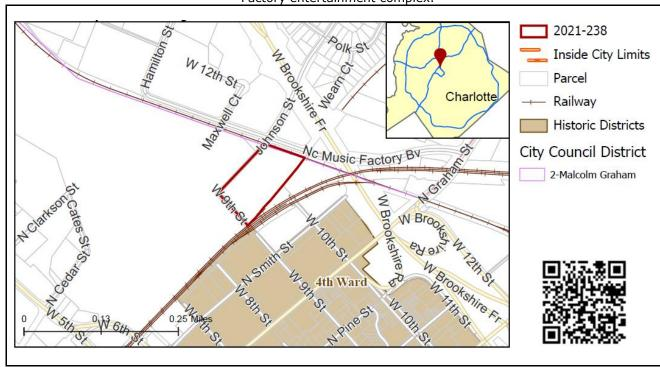
Proposed Zoning: MUDD-O (mixed use development district,

optional)

**LOCATION** Approximately 5.12 acres on the south side of NC Music Factory

Boulevard, adjacent to Elmwood Cemetery and near the NC Music

Factory entertainment complex.



**SUMMARY OF PETITION** 

The petition proposes to allow redevelopment of the site with 7,500 square feet of non-residential uses and up to  $\frac{82}{77}$  single family attached dwellings at  $\frac{16.02}{15.04}$  dwelling units per acre (DUA).

PROPERTY OWNER
PETITIONER
AGENT/REPRESENTATIVE

CCRP Seaboard LLC Lennar Carolinas, LLC Collin Brown & Brittany Lins

**COMMUNITY MEETING** 

Meeting is required and has been held. Report available online. Number of people attending the Community Meeting: 1.

The proposed development is compatible with the mixed-use developments in the area which is transitioning from industrial use

STAFF RECOMMENDATION	Staff recommends approval of this petition.
	<u>Plan Consistency</u> The petition is <b>consistent</b> with the Regional Activity Center recommendation of the 2040 Policy Map (2022).
	<ul> <li>Rationale for Recommendation</li> <li>The proposed single family attached development is consistent with the regional activity center recommendation, which is characterized by its urban form and mix of uses.</li> </ul>

to mixed use.

Petition 2021-238 (Page 2 of 7) Final Staff Analysis

- The proposed site plan provides fencing and vegetative screening between the residential development and existing industrial uses.
- The petition would provide "missing middle" housing in a growing mixed-use area surrounding the NC Music Factory entertainment complex.
- The petition could facilitate the following goals from the 2040 Comprehensive Plan:
  - 1 10 Minute Neighborhoods
  - 2 Neighborhood Diversity and Inclusion

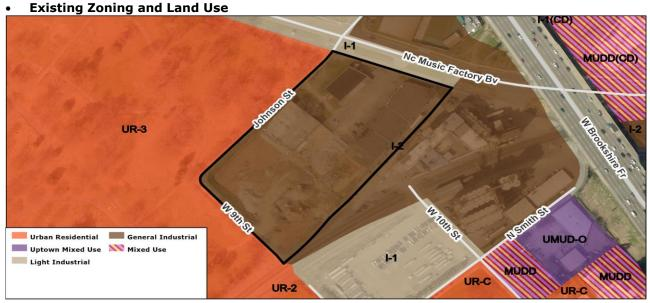
#### **PLANNING STAFF REVIEW**

### Proposed Request Details

The site plan accompanying this petition contains the following provisions:

- Proposes redevelopment of the site with 7,500 square feet of non-residential uses and 82 77 single family attached dwelling units.
- The 7,500 square feet of non-residential uses would be in adaptively reusing the building at the intersection of NC Music Factory Boulevard & Johnson Street. All MUDD uses would be allowed with the exception of the following prohibited uses: gas station, car wash, self-storage building, or accessory vehicular drive-through window. In the event that the building cannot be preserved, reserves the option to add an additional 14 townhome units in its place for a total of 96 dwelling units.
- Requests an optional provision to deviate from the typical streetscape standards along NC Music Factory Boulevard to eliminate the sidewalk due to site constraints caused by the existing railroad right of way.
- Limits building height to 55'.
- Proposes to abandon the right of way of both Johnson Street and W Ninth Street. A public easement would be provided, and the streets would be used as pedestrian and bicycle facilities. If the abandonment is not approved, the petitioner is required to install the code required curb and streetscape facilities.
- Vehicular access to the cemetery would be maintained.
- Commits to use of preferred building materials of brick, natural stone, stucco, cementitious siding, fiber cement, and metal.
- Limits the number of dwelling units per building to six.
- Commits to providing a minimum 6' tall aluminum fence and 10' wide landscape buffer area where feasible where feasible on the south side of the development.
- Commits to providing amenity areas with a minimum of two of the following elements: benches, public art, sculptures, enhanced landscaping, garden area, dog park, picnic table, workout equipment, and/or passive recreation.
- Provides an open space area in the northeastern corner of the site closest to the adjacent mill structure.
- Commits to enhancements associated with the Urban Arboretum Trail or a donation of \$15,000 to the city in lieu of those enhancements.

Petition 2021-238 (Page 3 of 7) Final Staff Analysis



The site is currently zoned I-2 and is surrounded by a mix of uses including industrial, institutional (Elmwood Cemetery), multifamily residential, and entertainment.



The site, marked by a red star, is situated between the NC Music Factory and Fourth Ward, and is surrounded by a mix of uses including industrial, institutional (Elmwood Cemetery), multifamily residential, and entertainment.



View of the site from NC Music Factory Boulevard. An active railroad lies between the site and it's sole point of access from the public right of way.

Petition 2021-238 (Page 4 of 7) Final Staff Analysis



The property to the north of the site across NC Music Factory Boulevard is developed with a commercial use.

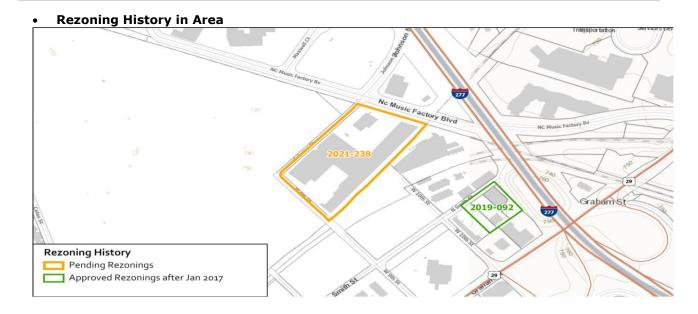


The property to the east of the site is development with industrial uses.



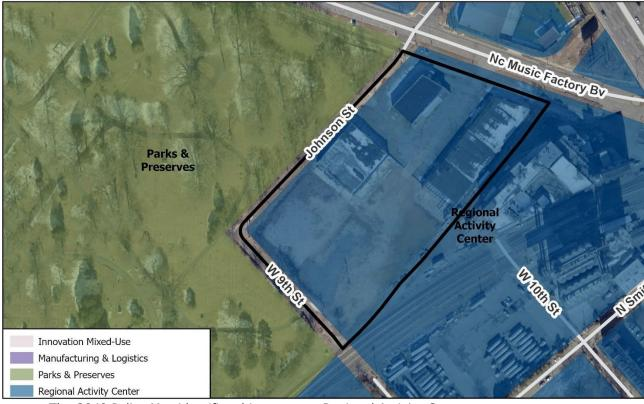
The property to the south and west of the site is occupied by Elmwood Cemetery.

Petition 2021-238 (Page 5 of 7) Final Staff Analysis



Petition Number	Summary of Petition	Status
2019-092	Request to rezone to UMUD-O HD-O to allow for the development of a high rise mixed-use building.	Approved

## • Public Plans and Policies



• The 2040 Policy Map identifies this area as a Regional Activity Center.

Petition 2021-238 (Page 6 of 7) Final Staff Analysis

#### TRANSPORTATION SUMMARY

- The site is located on three City-maintained local roads NC Music Factory Blvd, Johnson Street, and 9th Street. A Traffic Impact Study (TIS) is not needed for this site due to the site generating less than 2,500 trips. The site plan proposes to reconfigure Johnson Street and West Ninth Street to accommodate pedestrian and bicycle traffic in accordance with the Charlotte WALKS and Charlotte BIKES Plans. CDOT has no outstanding comments.
- Active Projects:
- o N/A
- Transportation Considerations
  - No outstanding issues.
- Vehicle Trip Generation:

Current Zoning:

Existing Use: 120 trips per day (based on 44,540 square feet of warehouse). Entitlement: 400 trips per day (based on 223,028 square feet of industrial uses).

Proposed Zoning: 1,575 trips per day (based on 77 townhomes and 7,500 square feet of retail).

### **DEPARTMENT COMMENTS** (see full department reports online)

- Charlotte Area Transit System: No comments submitted.
- Charlotte Department of Housing and Neighborhood Services: No comments submitted.
- Charlotte Department of Solid Waste Services: No outstanding issues.
- Charlotte-Douglas International Airport: No comments submitted.
- Charlotte Fire Department: No comments submitted.
- Charlotte-Mecklenburg Historic Landmarks: No comments submitted.
- Charlotte-Mecklenburg Police Department: No comments submitted.
- **Charlotte-Mecklenburg Schools:** The development allowed under the existing zoning could generate 0 students, while the development allowed under the proposed zoning may produce 5 students. Therefore, the net increase in the number of students generated from existing zoning to proposed is 5.
  - The proposed development is not projected to increase the school utilization over existing conditions (without mobile classroom units) as follows:
    - First Ward Creative Arts Academy at 100%.
    - Sedgefield Middle at 72%.
    - Myers Park High at 121%.
- Charlotte Water: Charlotte Water has accessible water system infrastructure for the rezoning boundary via an existing 2-inch water distribution main located along Johnson Street. Charlotte Water has accessible sanitary sewer system infrastructure for the rezoning boundary via an existing 8-inch gravity sewer main located along Johnson Street. See advisory comments at www.rezoning.org
- Erosion Control: No comments submitted.
- Mecklenburg County Land Use and Environmental Services Agency: See advisory comments at www.rezoning.org
- Mecklenburg County Parks and Recreation Department: No comments submitted.
- Stormwater Services Land Development Engineering: No outstanding issues.
- Storm Water Services: See advisory comments at www.rezoning.org
- Urban Forestry / City Arborist: No outstanding issues.

#### **OUTSTANDING ISSUES**

#### Transportation

1.—Provide a mountable curb on Johnston Street at the driveway into the site to differentiate between the ped/bike facility and motorized vehicular access. ADDRESSED

#### Environment

- 2. Confirm how the city tree within the Johnston Street right of way will be protected with regards to the potential new curb and gutter that will be moving toward the tree. ADDRESSED
- 3. Provide a tree protection plan regarding the city tree within the Johnston Street right of way.

  ADDRESSED

Petition 2021-238 (Page 7 of 7) Final Staff Analysis

# Site and Building Design

4.—Revise site plan and note VI.2 to commit to full evergreen screening or widen landscape buffer to 20'. ADDRESSED

See Attachments (applications, department memos, maps etc.) Online at <a href="https://www.rezoning.org">www.rezoning.org</a>

**Planner:** Joe Mangum (704) 353-1908