

Advanced Planning and Design

BUDGET WORKSHOP MARCH 9, 2022

1

Advanced Planning and Design Process

- 1. Projects proposed based on prioritization
- 2. City Council adopts projects with annual budget
- 3. Projects move through planning and early design with benchmarks to evaluate viability
- 4. Cost estimates determined around 30% design
- 5. Projects proposed for future funding and adopted by City Council

Costs incurred during Advanced Planning and Design are reimbursed by debt funding

© CITY of CHARLOTTE

Advanced Planning Transportation Projects

Roads

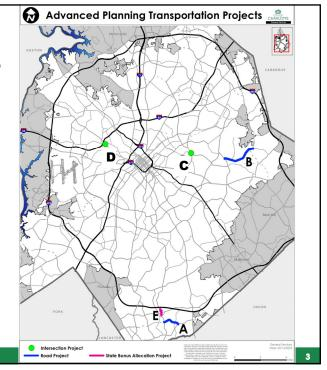
- A. Bryant Farms Road Extension (Rea Road to Ardrey Kell Road)
- B. Robinson Church Road (Harris Boulevard to Hood Road)

Intersections

- C. Eastway Drive/Shamrock Drive
- D. Ashley Road/Tuckaseegee Road/Freedom Drive

State Bonus Allocation Partially Funded

E. Rea Road Widening



© CITY of CHARLOTTE

3

Planning for Growth

Opportunities for mobility improvements exist beyond the current Advanced Planning projects

These mobility improvement opportunities require future evaluation to define and prioritize potential projects

Potential Mobility Improvement Corridors

Archdale Drive

Ardrey Kell Road

Bellhaven Boulevard

Carowinds Boulevard

Eastern Circumferential Road

Eastway Drive/General Industrial Road

Fairview Road/Sardis Road/Rama Road

Old Concord Road

Pavilion Boulevard

Ridge Road

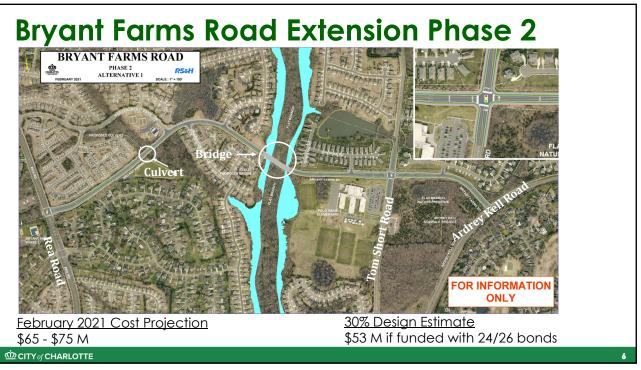
Tuckaseegee Road

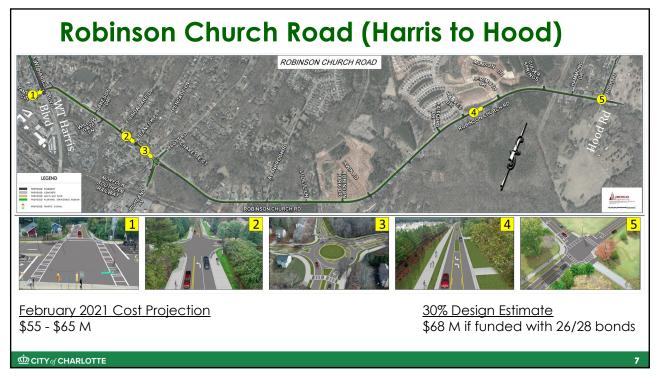
Yorkmont Road

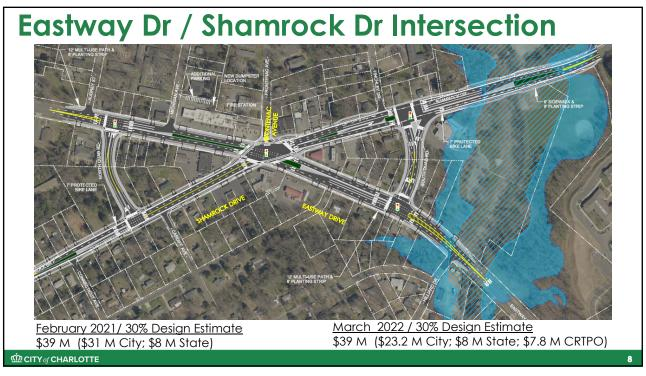
© CITY of CHARLOTTE

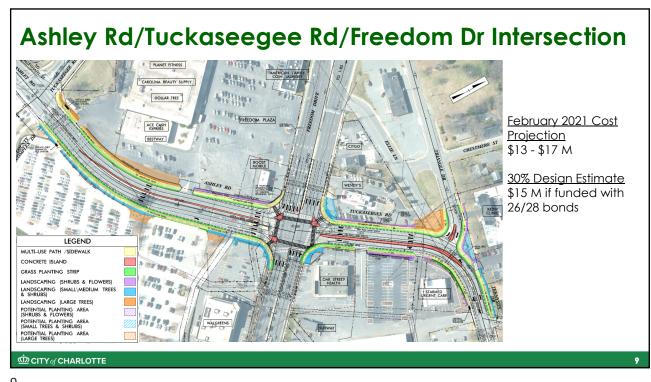
4

		2022 Bond FY 2023	2024 Bond FY 2025	2026 Bond FY 2027	2028 Bond FY 2029	Total
	PROJECTS FUNDED WITH GENERAL OBLIGATION BONDS	(Require Voter A	pproval)			
	Economic Development (Economy, Jobs, and Upward Mol	bility)		-		
	Promote Public/Private Partnerships	\$11,000,000	\$26,000,000	\$13,000,000	\$26,000,000	\$76,000,000
D (1 F	Support Ballantyne Reimagined Infrastructure	\$8,800,000	\$8,700,000			\$17,500,000
Draft 5-	Great Neighborhoods (Affordable and Sustainable Neighb	oorhoods)				
Dian 0	Create and Preserve Affordable Housing	\$50,000,000	\$50,000,000	\$50,000,000	\$50,000,000	\$200,000,00
Vacuu	Invest in Corridors of Opportunity	\$10,000,000	\$10,000,000		*	\$20,000,000
Year	Safe Communities (Safe, Healthy, and Inclusive Communi	-				1
	Enhance Transportation Safety (Vision Zero)	\$4,000,000	\$4,000,000	\$4,000,000	\$4,000,000	\$16,000,000
Bond	Transportation, Planning, and Environment (Accessibility		1	-		1
DONG	Improve Sidewalks and Pedestrian Safety	\$50,000,000	\$20,000,000	\$17,000,000	\$20,000,000	\$107,000,00
	Improve Eastway Drive/Shamrock Drive Intersection	\$12,700,000	\$18,300,000			\$31,000,000
Plan from	Mitigate Congestion	\$10,000,000	\$10,000,000	\$5,000,000	\$5,000,000	\$30,000,000
I Idii II Oili	Connect Bicycle Facilities	\$8,000,000	\$8,000,000	\$8,000,000	\$8,000,000	\$32,000,000
EV 0000	Resurface Streets	\$8,000,000	\$8,000,000	\$8,000,000	\$8,000,000	\$32,000,000
FY 2022	Connect Northeast Corridor Infrastructure	\$6,000,000	* :		-	\$6,000,000
112022	Construct Improvements with Bonus Allocation Funding	\$6,000,000			-	\$6,000,000
Dudast	Repair and Replace Bridges	\$5,000,000	\$6,000,000	\$6,000,000	\$6,000,000	\$23,000,000
Budget	Upgrade Traffic Control Devices	\$4,500,000	\$5,000,000	\$5,000,000	\$5,000,000	\$19,500,000
	Maintain Intelligent Transportation Systems	\$4,000,000	\$4,000,000	\$4,000,000	\$4,000,000	\$16,000,000
	Construct Road #1 from Advanced Planning Program		\$20,000,000	\$50,000,000		\$70,000,000
	Construct Road #2 from Advanced Planning Program			\$20,000,000	\$50,000,000	\$70,000,000
	Construct Intersection #2 from Advanced Planning Program			\$8,000,000	\$12,000,000	\$20,000,000
	Total General Obligation Bonds	\$198,000,000	\$198,000,000	\$198,000,000	\$198,000,000	\$792,000,00









9

State Bonus Allocation - Rea Road Widening



February 2021 Cost Projection \$13 - \$17 M

30% Design Estimate \$14 M

Partially Reimbursed by State Bonus Allocation Funding

\$7,300,000 City \$6,673,940 State

© CITY of CHARLOTTE

10

Advanced Planning and Design Transportation Bond Funding Needed

•				
roject Name	February 2021 Estimate Pre- Planning Estimate	March 2022 Estimate 30% Design Estimate		
Bryant Farms Road Extension (Rea Road to Ardrey Kell Road) Robinson Church Road (Harris Boulevard to Hood Road)	\$65 - \$75 M	\$53 M 24/26 Bonds		
Robinson Church Road (Harris Boulevard to Hood Road)	\$55 - \$65 M	\$68 M 26/28 Bonds		
Ashley Road/Tuckaseegee Road/Freedom Drive	\$13 - \$17 M	\$15 M 26/28 Bonds		
Road/Freedom Drive Eastway Drive/Shamrock Drive	\$39 M * (\$31 M City; \$8 M State)	\$39 M (\$23.2 M City; \$8 M State; \$7.8 M CRTPO) 22/24 Bonds		
State Bonus Allocation Funding - Rea Road Widening	\$13 - \$17 M	\$14 M (\$7.3 M City; \$6.7 M State) 22 Bond		
		* 30% Design Complete		

11

Robinson Church Road Funding Opportunity



Funding Scenario	2022 Bond	2024 Bond	2026 Bond	2028 Bond	Total
Fund road in 2026 and 2028 bonds (no CRTPO funds)	-	-	\$12.5M	\$55.5M	\$68.0M
Advance schedule, receive \$6.2M of CRTPO funding, and split into three phases	-	\$7.8M	\$18.5M	\$32.5M	\$58.8M

ம் city of Charlotte

12