

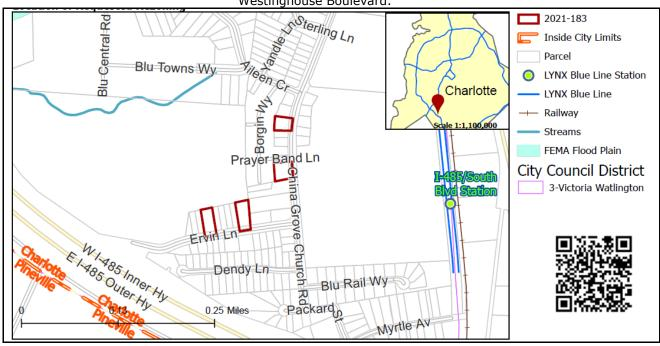


REQUEST

LOCATION

R-8(CD) (single family residential, conditional) Current Zoning: Proposed Zoning: R-8 (single family residential)

Approximately 1.12 acres located on the north side of Ervin Lane and west side of China Grove Church Road, south of East Westinghouse Boulevard.



SUMMARY OF PETITION

The petition proposes to allow all uses in the R-8 zoning district on an assemblage of parcels that are currently developed with single family homes.

PROPERTY OWNER PETITIONER AGENT/REPRESENTATIVE COMMUNITY MEETING

Borgin Properties, LLC James Howell James Howell

Meeting is not required.

STAFF	Staff recommends approval of this petition.	
RECOMMENDATION	<u>Plan Consistency</u> The petition is consistent with the <i>Sharon & I-485 Transit Station Area Plan</i> (2009) recommendation for single family residential uses up to 8 dwelling units per acre on the site.	
	 Rationale for Recommendation The rezoning of these parcels from the existing R-8 (CD) zoning and its associated site plan would allow for infill development on the sites which, given their acreage, are currently underutilized. This petition is consistent with the proposed land use for the area. The approval of this petition would maintain uniformity with the surrounding zoning designations and development patterns. 	

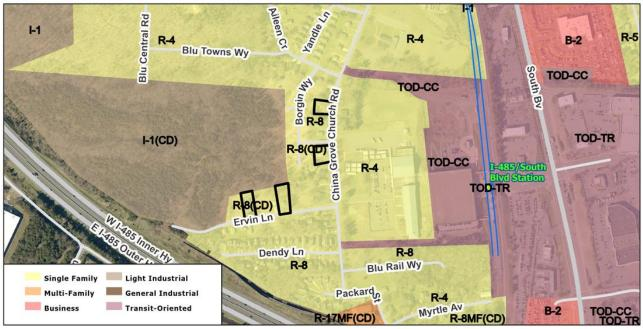
PLANNING STAFF REVIEW

Proposed Request Details

This is a conventional rezoning petition with no associated site plan.

Allows all uses in the R-8, single family residential, zoning district.

Existing Zoning and Land Use



• These parcels were rezoned as part of petition 1997-090 which rezoned the area from R-4 to R-8(CD). The surrounding land uses include single family residential and institutional uses.



The subject sites are denoted with red stars.



North of the parcels are single family homes.



• East of the parcels is Sterling Elementary School.

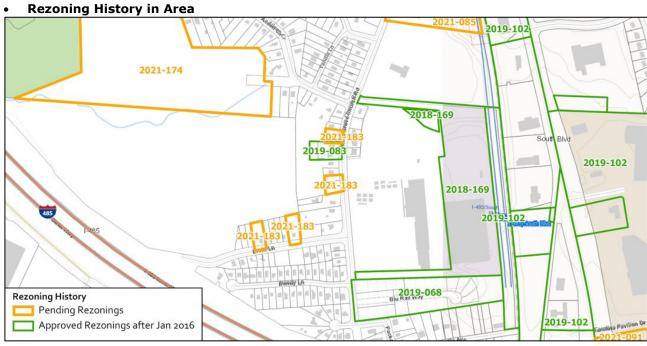


South of the parcels are single family homes.



West of the subject area is a large swath of vacant land.

Petition 2021-183



Petition Number	Summary of Petition	Status
2018-169	Amendment to zoning ordinance to replace 3 existing transit oriented development districts with 4 new transit oriented development districts and regulations. The amendment resulted in 3 existing conventional districts translating to the new TOD-CC district.	Approved
2019-068	Rezoned 6.17 acres from R-4 to R-8.	Approved
2019-083	Rezoned 0.56 acres from R-4 to R-8.	Approved
2019-102	Rezoned 1,7771.18 acres under a range of zoning districts to TOD-UC, TOD-NC, TOD-CC, or TOD-TR.	Approved
2021-085	Rezoning 4.55 acres from I-1 and I-2 to I-2(CD).	
2021-091	Rezoning 1.21 acres from TOD-CC to MUDD-O.	Pending
2021-174	Rezoning 36.73 acres from B-2(CD), R-12MF, and R-4 to UR-C and UR-2(CD).	Pending

Public Plans and Policies



The Sharon & I-485 Transit Station Area Plan (2009) recommends single family residential uses up to 8 dwelling units per acre for the site.

TRANSPORTATION SUMMARY

The site is located adjacent to China Grove Church Road, a City-maintained minor collector and Ervin Lane a City-maintained local street. A Traffic Impact Study (TIS) is not needed for this site. CDOT will coordinate site access and streetscape improvement requirements during permitting.

Active Projects:

- There are no active projects near the site.
- **Transportation Considerations**
 - No outstanding issues.
- **Vehicle Trip Generation:**

Current Zonina:

Existing Use: 55 trips per day (based on 4 single family homes). Entitlement: 55 trips per day (based on 4 single family homes). Proposed Zoning: 105 trips per day (based on 8 single family homes).

DEPARTMENT COMMENTS (see full department reports online)

- Charlotte Area Transit System: No comments submitted.
- Charlotte Department of Housing and Neighborhood Services: No comments submitted.
- Charlotte Department of Solid Waste Services: See advisory comments at www.rezoning.org
- Charlotte Fire Department: See advisory comments at www.rezoning.org
- Charlotte-Mecklenburg Schools: The development allowed under the existing zoning could generate 3 students, while the development allowed under the proposed zoning may produce 5 students. Therefore, the net increase in the number of students generated from existing zoning to proposed is 2 students.
 - The proposed development is not projected to increase the school utilization over existing conditions (without mobile classroom units) as follows:
 - Sterling Elementary at 119%
 - Quail Hollow Middle at 124%
 - South Mecklenburg High at 134%.
- Charlotte Water: No comments submitted.
- Erosion Control: No comments submitted.

- Mecklenburg County Land Use and Environmental Services Agency: See advisory comments at www.rezoning.org
- Mecklenburg County Parks and Recreation Department: No comments submitted.
- Stormwater Services Land Development Engineering: No comments submitted.
- Storm Water Services: See advisory comments at www.rezoning.org
- **Urban Forestry / City Arborist:** No comments submitted.

See Attachments (applications, department memos, maps etc.) Online at www.rezoning.org

Planner: Holly Cramer (704) 353-1902



Goals Relevant to Rezoning Determinations

Rezoning Petition # 2021-183

The following table represents an overview of the relationship between the **Charlotte Future 2040 Comprehensive Plan** and **Rezoning Petitions**. This is an evolving analysis that is expected to be refined when **Policy Mapping** is completed and adopted (anticipated early 2022).

Please note: not all goals will apply to all rezoning petitions.

Goals	Goal Description	Relationship to Charlotte Future 2040 Comprehensive Plan
	Goal 1: 10- Minute Neighborhoods All Charlotte households should have access to essential amenities, goods, and services within a comfortable and tree-shaded 10-minute walk, bike, or transit trip by 2040. Not all neighborhoods are expected to include every essential amenity, good, or service, but every resident should have access within a ½ mile walk or a 2-mile bike or transit ride.	
	Goal 2: Neighborhood Diversity & Inclusion Charlotte will strive for all neighborhoods to have a diversity of housing options by increasing the presence of middle density housing (e.g. duplexes, triplexes, fourplexes, townhomes, accessory dwelling units, and other small lot housing types) and ensuring land use regulations allow for flexibility in creation of housing within existing neighborhoods.	X
(AR)	Goal 3: Housing Access for All Charlotte will ensure opportunities for residents of all incomes to access affordable housing through the preservation of naturally occurring affordable and workforce housing and increasing the number of affordable and workforce housing units through new construction.	X
	Goal 4: Trail & Transit Oriented Development (2-TOD) Charlotte will promote moderate to high- intensity, compact, mixed-use urban development along high-performance transit lines and near separated shared-use paths or trails.	X

	Goal 5: Safe & Equitable Mobility Charlotte will provide safe and equitable mobility options for all travelers regardless of age, income, ability, race, where they live, or how they choose to travel. An integrated system of transit and tree- shaded bikeways, sidewalks, shared-use paths, and streets will support a sustainable, connected, prosperous, and innovative network that connects all Charlotteans to each other, jobs, housing, amenities, goods, services and the region.	
	Goal 6: Healthy, Safe & Active Communities All Charlotteans will live and work in safe and resilient neighborhoods that enable healthy and active lifestyles by reducing exposure to harmful environmental contaminants, expanding and improving the quality of tree canopy, encouraging investment in walking, cycling, and recreation facilities, and providing access to healthy food options and healthcare services.	N/A
	Goal 7: Integrated Natural & Built Environments Charlotte will protect and enhance its surface water quality, tree canopy, and natural areas with a variety of trees, plantings, green infrastructure, green building practices, and open space at different scales throughout the entire community as a component of sustainable city infrastructure that addresses the threat of climate change.	
©ÍÍ)	Goal 8: Diverse & Resilient Economic Opportunity Charlotteans will have opportunity for upward economic mobility through access to a diverse mix of jobs and careers that align with education and skill levels of residents and the economic strengths of the region.	N/A
	Goal 9: Retain Our Identity & Charm Charlotte will cultivate community-driven placemaking and identity, while limiting displacement and retaining the essence of existing neighborhoods by intentionally directing redevelopment.	N/A
	Goal 10: Fiscally Responsible	

N/A

Charlotte will align capital investments with the

adopted growth strategy and ensure the benefit of public and private sector investments benefit

all residents and limit the public costs of

accommodating growth