

CHARLOTTE FUTURE 2040 COMMUNITY AREA PLANNING

Implementing the Charlotte Future 2040 Comprehensive Plan

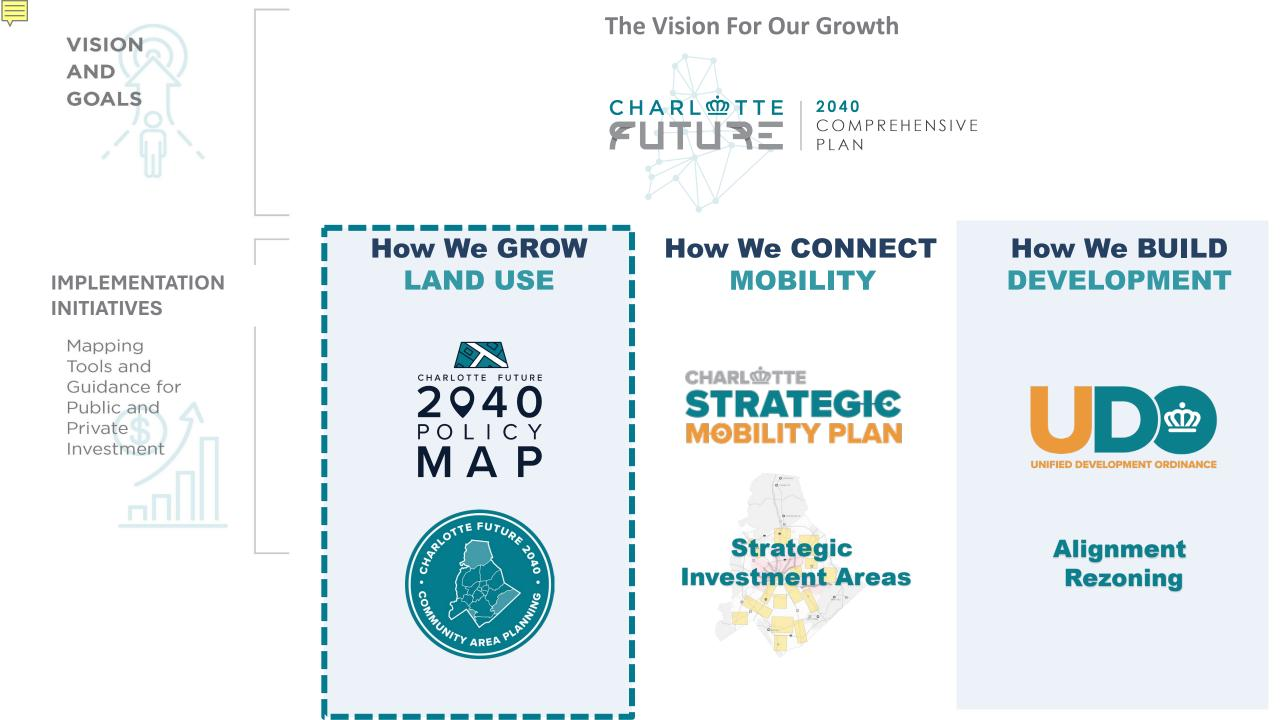
TRANSPORTATION, PLANNING, DEVELOPMENT COMMITTEE MARCH 4, 2024

CITY of **CHARLOTTE**

Presentation Overview

- Community Area Planning Relationship to other initiatives
- CAP Process & Expected Outcomes
- Engagement Framework + Results
- Next Steps





Layered Approach to Planning



CHARLOTTE FUTURE 2040 COMMUNITY AREA PLANNING

Ē

Community Area Planning (CAP)

Purpose: Provide <u>community-level guidance</u> for growth & development *(including places, mobility, open space, capital facilities, community facilities & amenities)*

Approach:

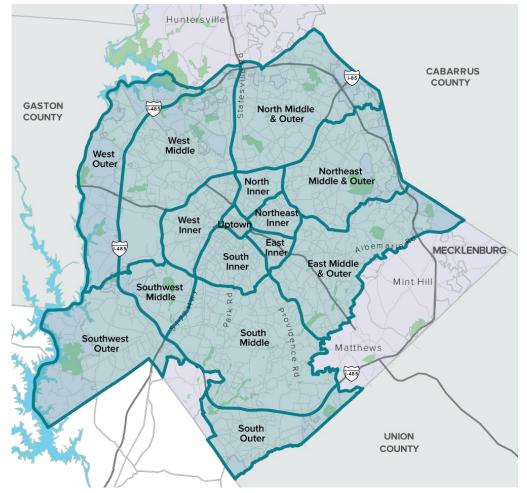
- Citywide = Equitable
- Larger geographies = Efficient

Expected Outcomes:

- <u>14 Community Area Plans</u>
 - Policy Map Refinements
 - Planned + Needed Projects/Programs
 - Illustrative Concepts
 - Implementation Strategy
- <u>Refined 2040 Policy Map</u>



Community Area Planning Geographies



Communicating Expected Outcomes

Ę

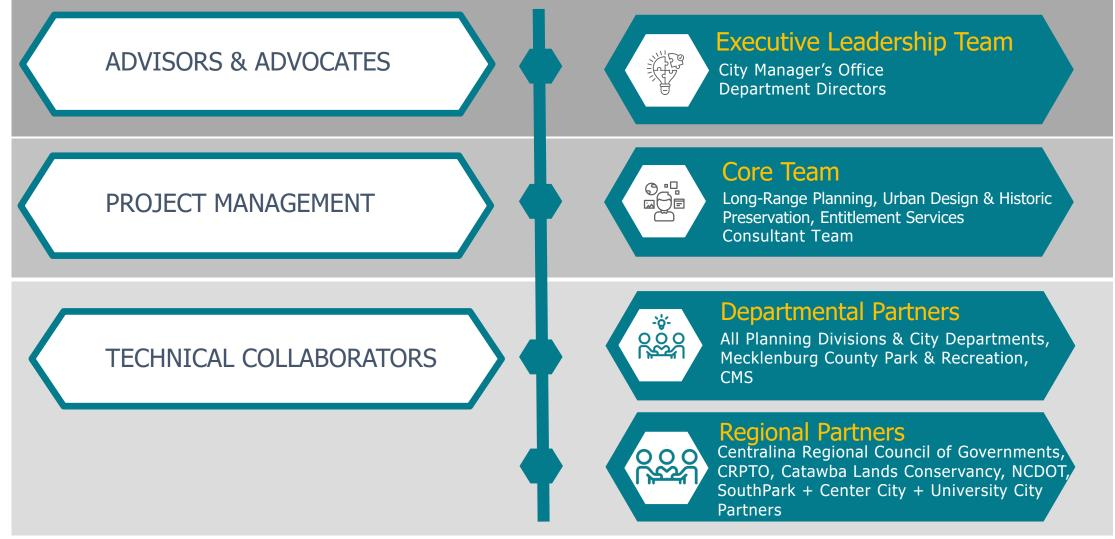
	Regulations
But not	Create regulations or laws (Updated regulations included in Unified Development Ordinance)
But not	Provide funding and implementation overnight
But not	Rezone property
But not	Stop development
	But not

Process + Plan Components



Our Team

Ę



CHARLOTTE FUTURE 2040 COMMUNITY AREA PLANNING

Community Engagement

Our Equitable & Inclusive Strategy

CONSTANT





<u>130,000+ Interactions</u> To Date



Library Office Hours

1,040 Office Hours**179** Interactions



Other Meetings Virtual P

33 Meetings 1,500 Interactions

222

Workshops

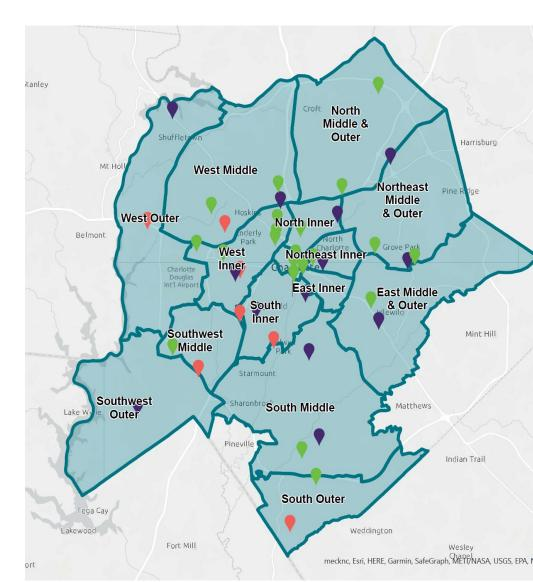
42 Workshops

445 Participants

877 Comments

Virtual Platforms 100,000+

Interactions



How input was used?

External Engagement

- Input = 42 Workshops, 42 Focus Areas
- Community-Driven Revisions
 - Balancing Priorities
 - <u>Confirming the Vision</u>
 - Enhancing Activity Centers
- Alignment with Vision & Values
- Refined 1% of Policy Map

Internal Engagement

• Input = Partners (Alignment Rezoning, Corridors of Opportunity, Strategic Investment Areas, Park & Rec, Catawba Lands Conservancy, Centralina Council)

Technical Revisions

- Translation corrections
- Edge refinements
- Data updates
- Improved accuracy
- Refined 5% of Policy Map



<u>Total Change</u>: 6% of Policy Map Refined



CHARLOTTE FUTURE 2040 COMMUNITY AREA PLANNING

Timeline	REVISED POLICY MAP & MANUAL	CAP ENGAGEMENT
SPRING '24	 1st Draft Revised Policy Map + Manual 90-day Public Comment Period 	Youth Community Planning Day ARZ Community Workshops CAP Pop-Up Events
SUMMER '24		CAP Focus Groups (UNCC Partnership) City of Charlotte Staff Workshops
FALL '24	 2nd Draft Revised Policy Map + Manual 90-day Public Comment Period 	Phase 3 CAP Community Workshops (8)
WINTER '25	 3rd Draft Revised Policy Map + Manual 90-day Public Comment Period 	Public Release: 14 Draft Plans
CHARLOTTE FUTURE 20	 Substitution Subst	 Phase 3 Community Workshops 4 In-Person, 4 Virtual Stations: Mobility, Sustainability + Open Space, Public Services, Comm. Character Objective: Identify Planned + Needed Projects & Programs

DRAFT Document Design



CHARLOTTE FUTURE 2040 COMMUNITY AREA PLANNING

Ę



Questions?

VISIT OUR WEBSITE

cltfuture2040.com

FOLLOW US



